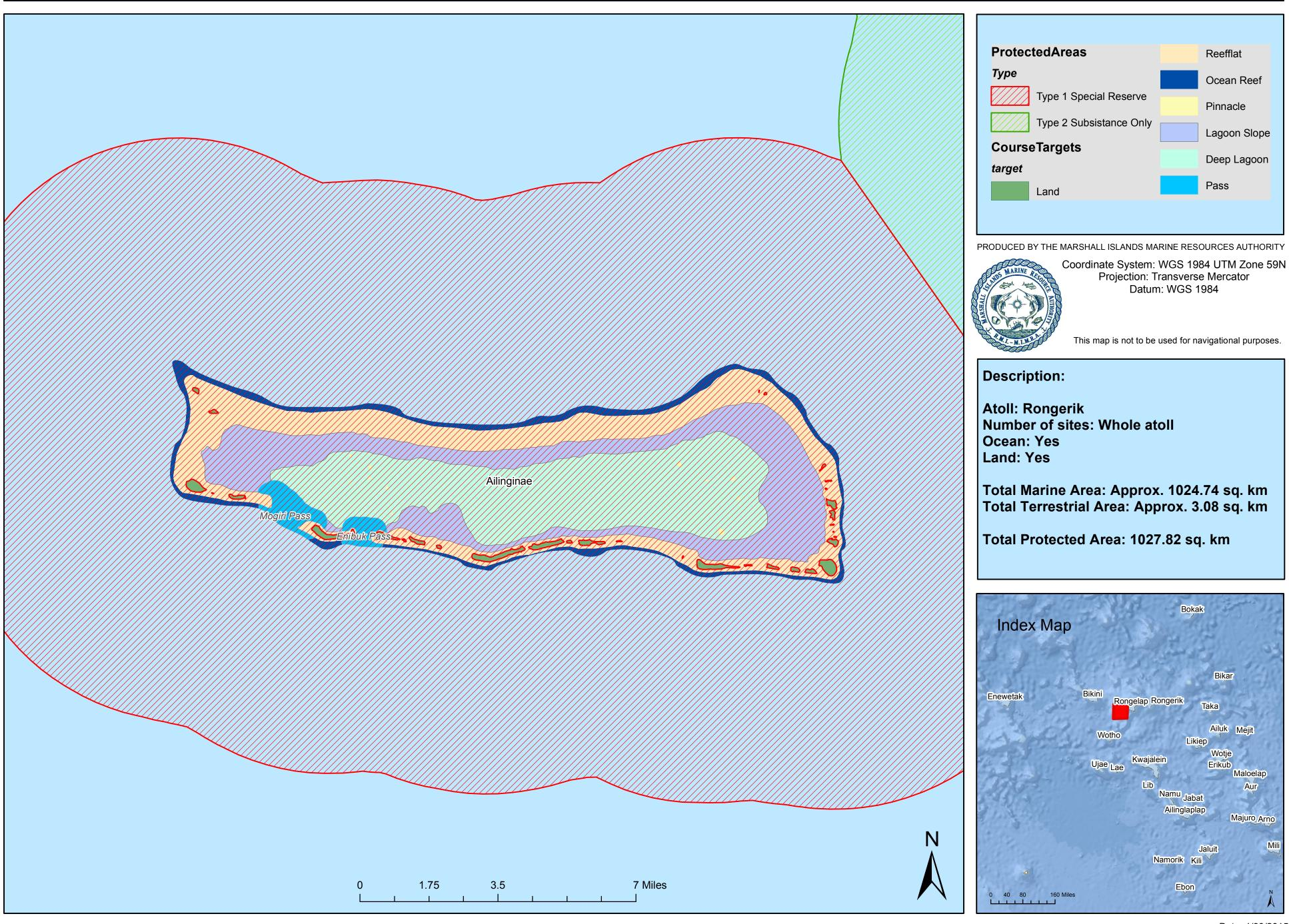
Ailingae Atoll Protected Area

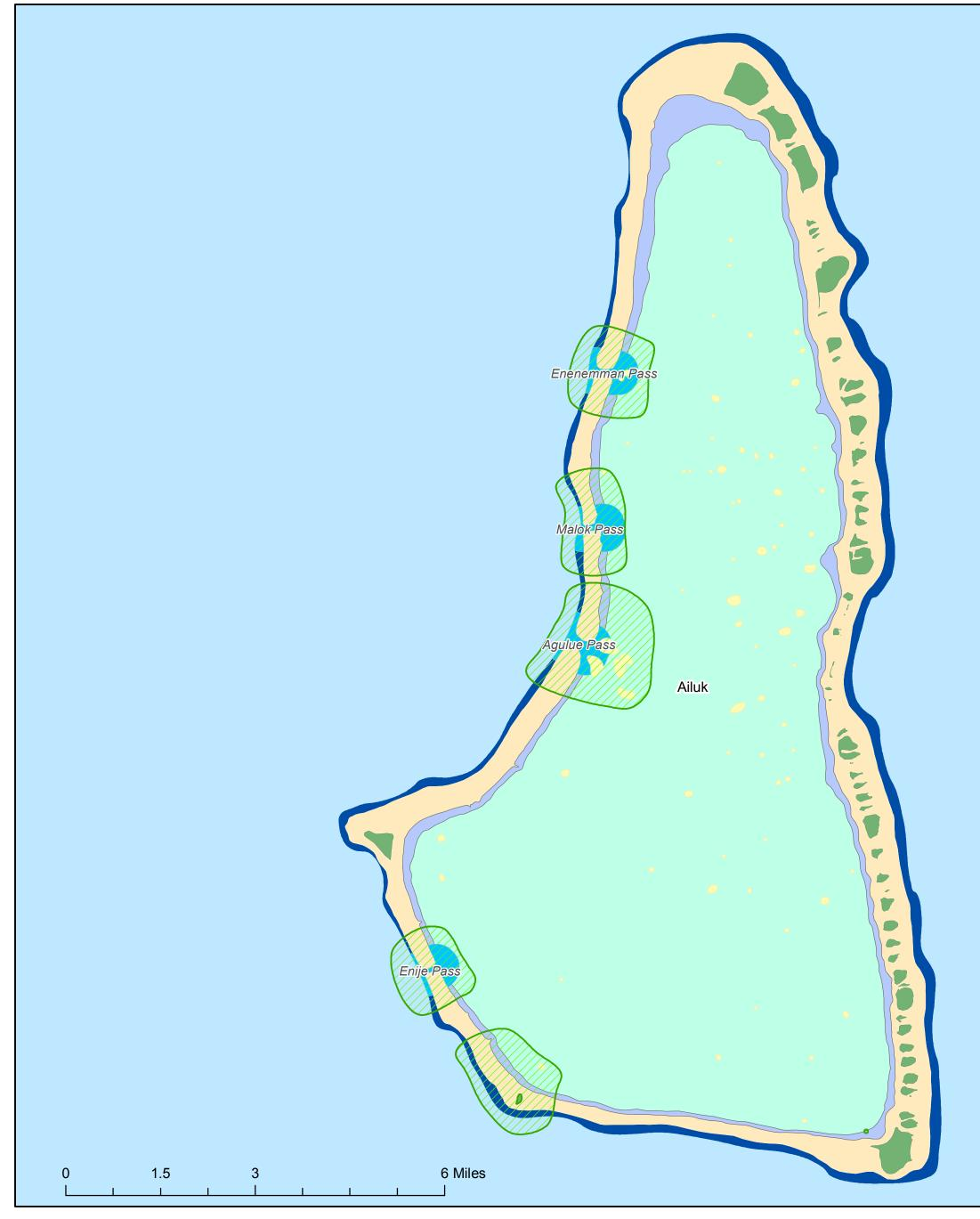


What is a Protected Area?

A protected area is an area where natural resources are effectively conserved and managed under the rules and regulations set out in a management plan. There are two types of protected areas: Type I – Areas where sustainable subsistence harvesting is allowed. Only very limited commercial use of natural resources is permitted.

Type II – This type of area is subject to no-take or a very low level of subsistence or special occasion activities. A high level of protection for biodiversity is provided.

Ailuk Atoll Protected Area



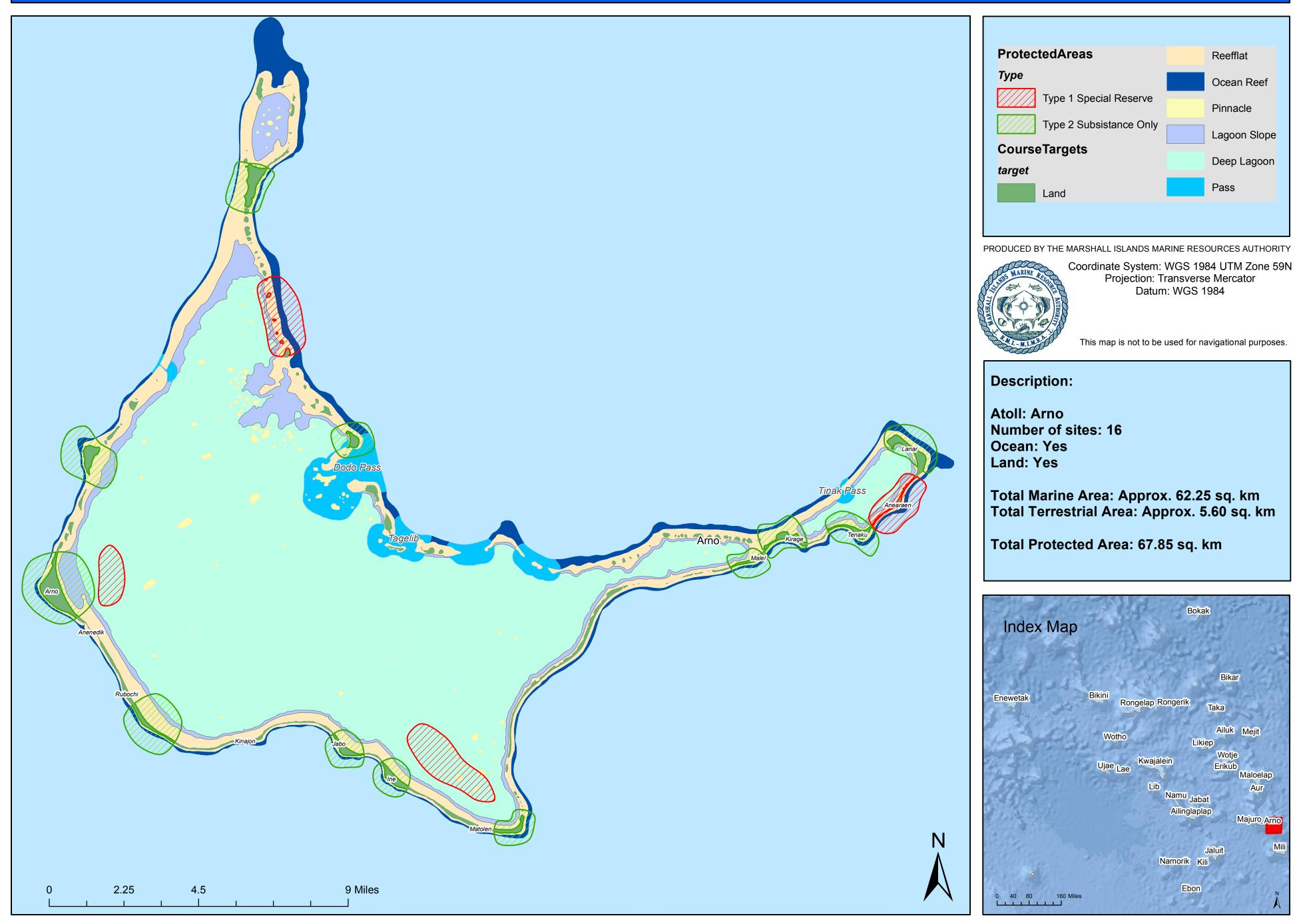
What is a Protected Area?

A protected area is an area where natural resources are effectively conserved and managed under the rules and regulations set out in a management plan. There are two types of protected areas: Type I – Areas where sustainable subsistence harvesting is allowed. Only very limited commercial use of natural resources is permitted. Type II –This type of area is subject to no-take or a very low level of subsistence or special occasion activities. A high level of protection for biodiversity is provided.

Protected	Areas		Reefflat
Туре			Ocean Reef
Тур	be 1 Special Reserve		Pinnacle
Тур	be 2 Subsistance Only		Lagoon Slope
CourseTa	rgets		Deep Lagoon
target			Pass
Lar	nd	_	1 000
PRODUCED BY TH	IE MARSHALL ISLANDS M	ARINE RESO	OURCES AUTHOR
MARINE ALL		Transverse m: WGS 1	e Mercator 984
A. M.I.M.	This map is not to be	e used for na	avigational purpos
	f sites: 6		-
Number o Ocean: Ye Land: No Total Mari Total Terro Total Prot	f sites: 6 es ne Area: Appro	prox. 0	sq. km
Number o Ocean: Ye Land: No Total Mari Total Terro Total Prot	f sites: 6 es ne Area: Appro estrial Area: Ap ected Area: 102	oprox. 0 24.74 sq	sq. km . km
Number o Ocean: Ye Land: No Total Mari Total Terro Total Prot	f sites: 6 es ne Area: Appro estrial Area: Ap ected Area: 102 : Aliet Islet	prox. 0	sq. km . km
Number o Ocean: Ye Land: No Total Mari Total Terro Total Prot	f sites: 6 es ne Area: Appro estrial Area: Ap ected Area: 102 : Aliet Islet	oprox. 0 24.74 sq	sq. km . km
Number o Ocean: Ye Land: No Total Mari Total Terro Total Prot	f sites: 6 es ne Area: Appro estrial Area: Ap ected Area: 102 : Aliet Islet	et.74 sq Bokal	sq. km . km
Number of Ocean: Ye Land: No Total Mari Total Terro Total Prot Unknown:	f sites: 6 es ne Area: Appro estrial Area: Ap ected Area: 102 : Aliet Islet lap	et.74 sq Bokal	sq. km J. km
Number of Ocean: Ye Land: No Total Mari Total Terro Total Prot Unknown:	f sites: 6 es ne Area: Appro estrial Area: Ap ected Area: 102 : Aliet Islet lap	A.74 sq Bokal Bokal Rongerik	sq. km J. km Bikar Taka
Number of Ocean: Ye Land: No Total Mari Total Terro Total Prot Unknown:	f sites: 6 es ne Area: Appro estrial Area: Ap ected Area: 102 : Aliet Islet Aliet Islet Iap Bikini Rongelap I Wotho Ujae Lae	eprox. 0 24.74 sq Bokal Bokal Rongerik	sq. km J. km Bikar Taka Ailuk Mejit Wotje Erikub Maloelap
Number of Ocean: Ye Land: No Total Mari Total Terro Total Prot Unknown:	f sites: 6 es ne Area: Appro estrial Area: Ap ected Area: 102 : Aliet Islet lap	eprox. 0 24.74 sq Bokal Bokal Rongerik	sq. km J. km Bikar Taka Alluk Mejit Wotje Erikub Maloelap Aur
Number of Ocean: Ye Land: No Total Mari Total Terro Total Prot Unknown:	f sites: 6 es ne Area: Appro estrial Area: Ap ected Area: 102 : Aliet Islet Aliet Islet Iap Bikini Rongelap I Wotho Ujae Lae	A.74 SQ Bokal Bokal Rongerik Likia Iein Namu Jaba Ailinglapla	sq. km J. km
Number of Ocean: Ye Land: No Total Mari Total Terro Total Prot Unknown:	f sites: 6 es ne Area: Appro estrial Area: Ap ected Area: 102 : Aliet Islet Aliet Islet Iap Bikini Rongelap I Wotho Ujae Lae	A.74 SQ Bokal Bokal Rongerik Likie Iein Namu Jaba Ailinglapla	sq. km J. km

Ν

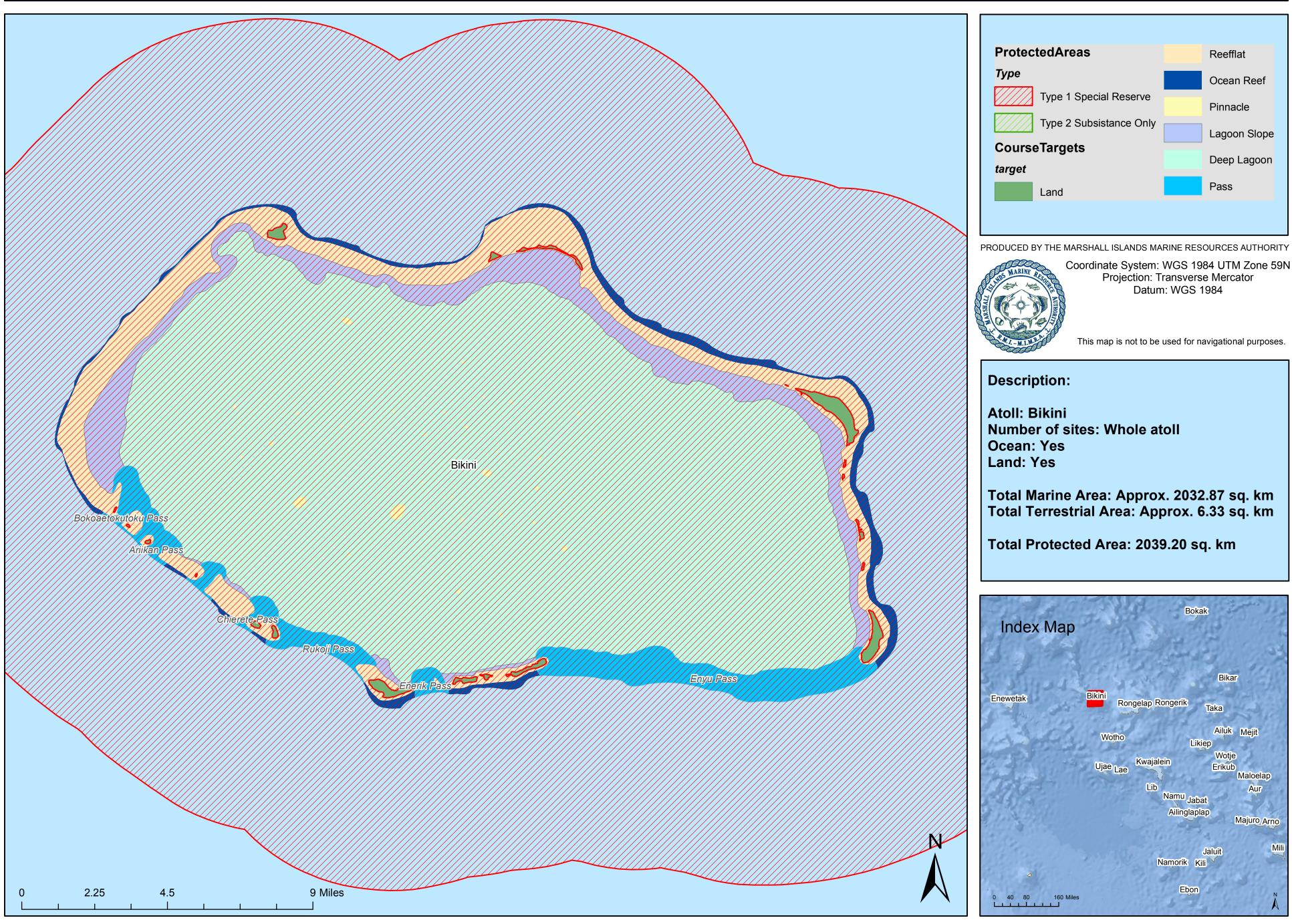
Arno Atoll Protected Area



What is a Protected Area?

A protected area is an area where natural resources are effectively conserved and managed under the rules and regulations set out in a management plan. There are two types of protected areas: Type I – Areas where sustainable subsistence harvesting is allowed. Only very limited commercial use of natural resources is permitted. Type II – This type of area is subject to no-take or a very low level of subsistence or special occasion activities. A high level of protection for biodiversity is provided.

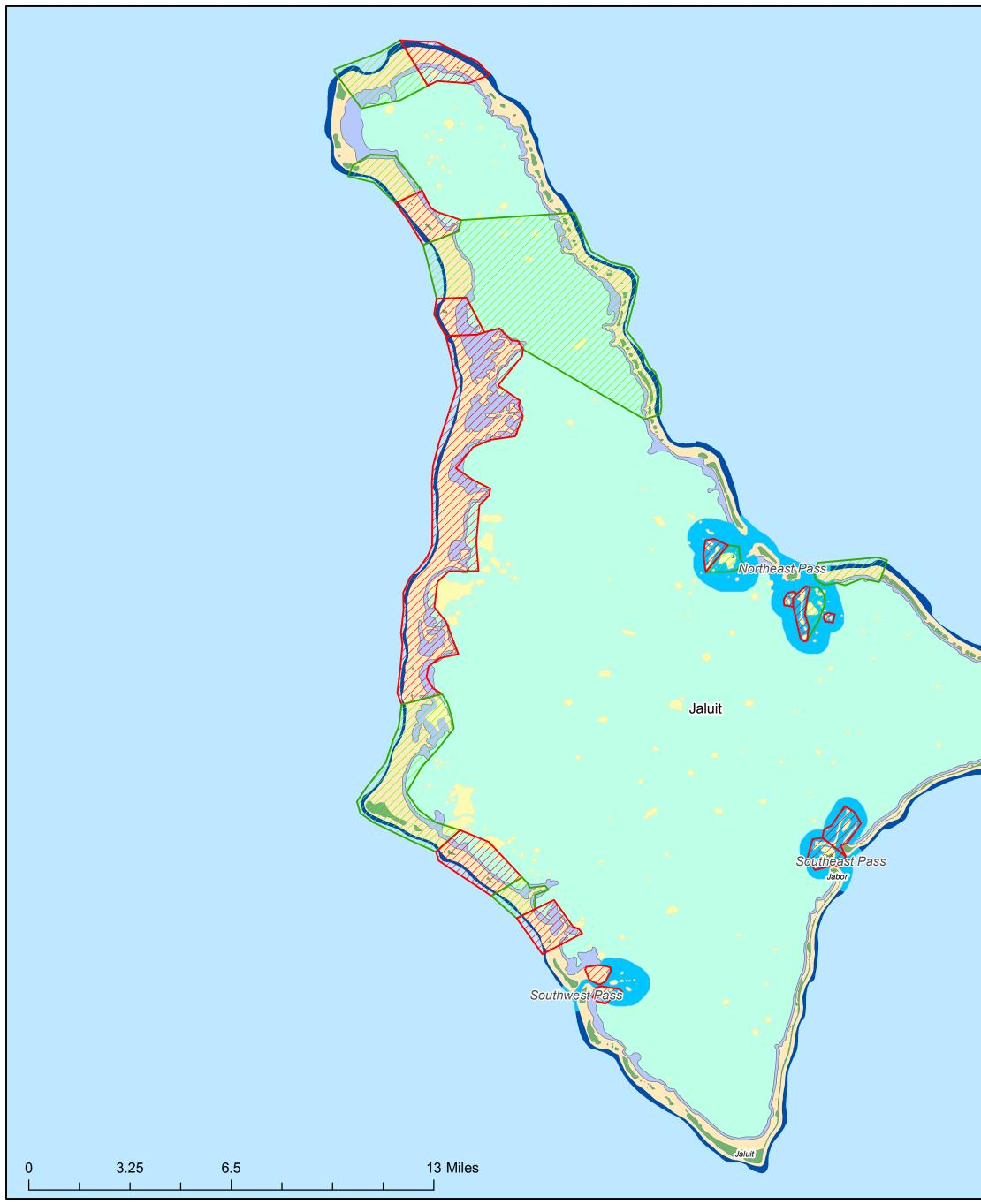
Bikini Atoll Protected Area



What is a Protected Area?

A protected area is an area where natural resources are effectively conserved and managed under the rules and regulations set out in a management plan. There are two types of protected areas: Type I – Areas where sustainable subsistence harvesting is allowed. Only very limited commercial use of natural resources is permitted. Type II – This type of area is subject to no-take or a very low level of subsistence or special occasion activities. A high level of protection for biodiversity is provided.

Jaluit Atoll Protected Area

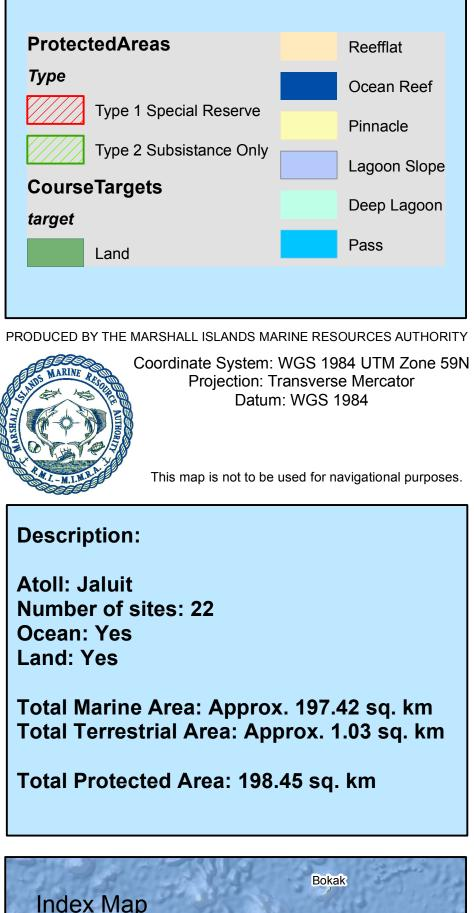


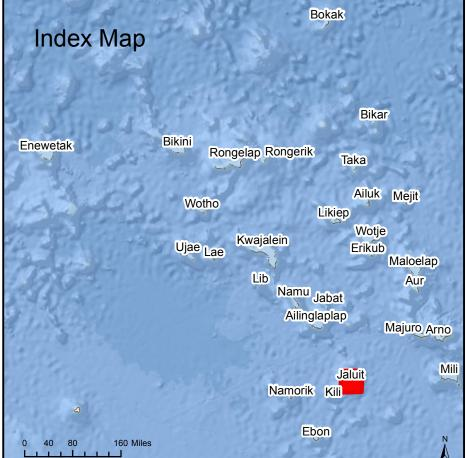
What is a Protected Area?

A protected area is an area where natural resources are effectively conserved and managed under the rules and regulations set out in a management plan. There are two types of protected areas: Type I – Areas where sustainable subsistence harvesting is allowed. Only very limited commercial use of natural resources is permitted. Type II – This type of area is subject to no-take or a very low level of subsistence or special occasion activities. A high level of protection for biodiversity is provided.

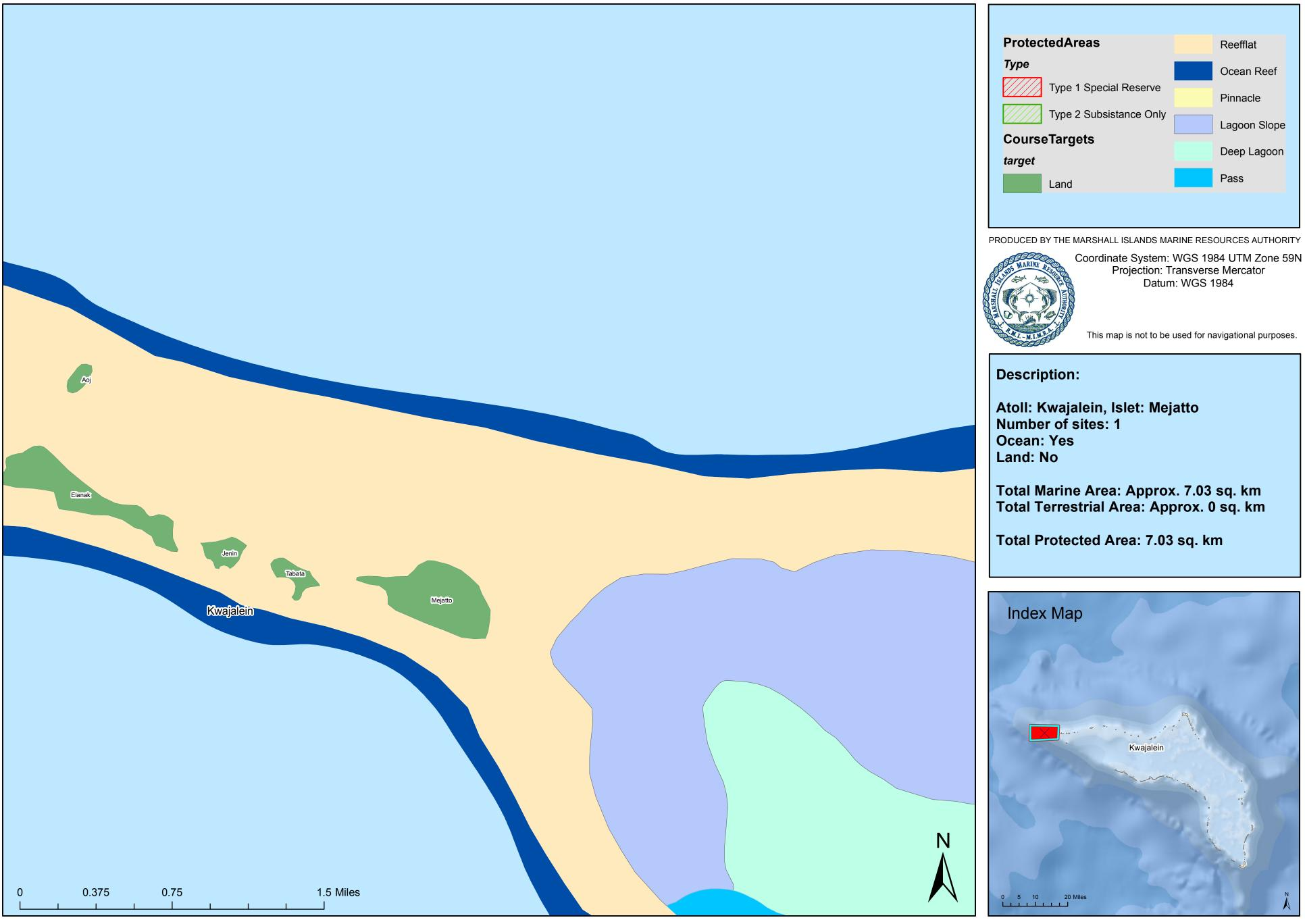








Kwajalein Atoll Protected Area - Mejatto



What is a Protected Area?

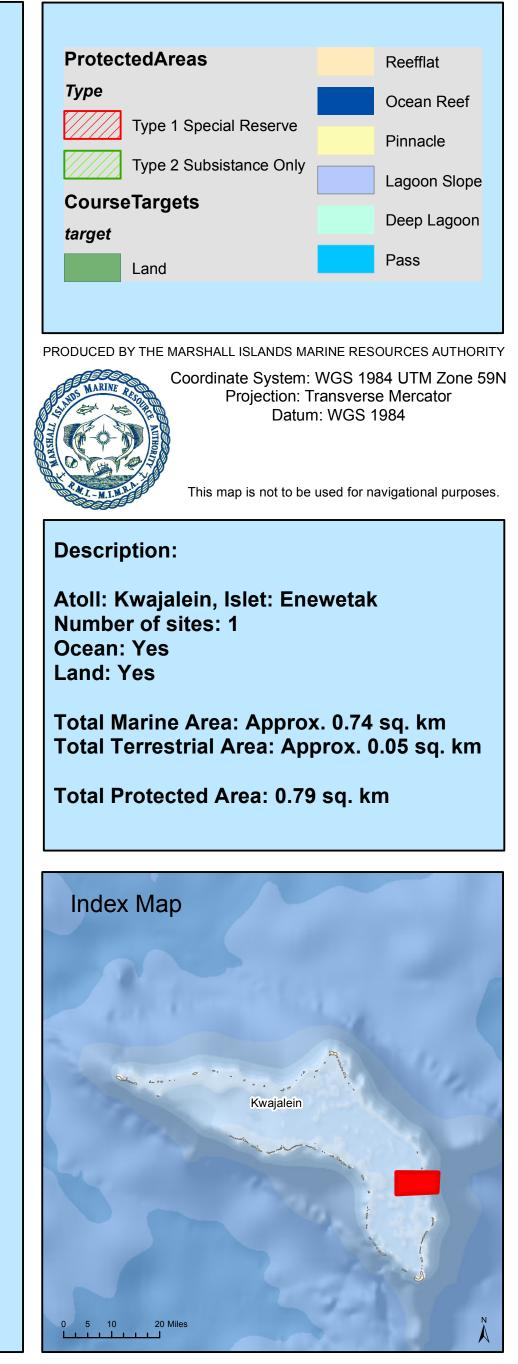
A protected area is an area where natural resources are effectively conserved and managed under the rules and regulations set out in a management plan. There are two types of protected areas: Type I – Areas where sustainable subsistence harvesting is allowed. Only very limited commercial use of natural resources is permitted. Type II – This type of area is subject to no-take or a very low level of subsistence or special occasion activities. A high level of protection for biodiversity is provided.

Kwajalein Atoll Protected Area



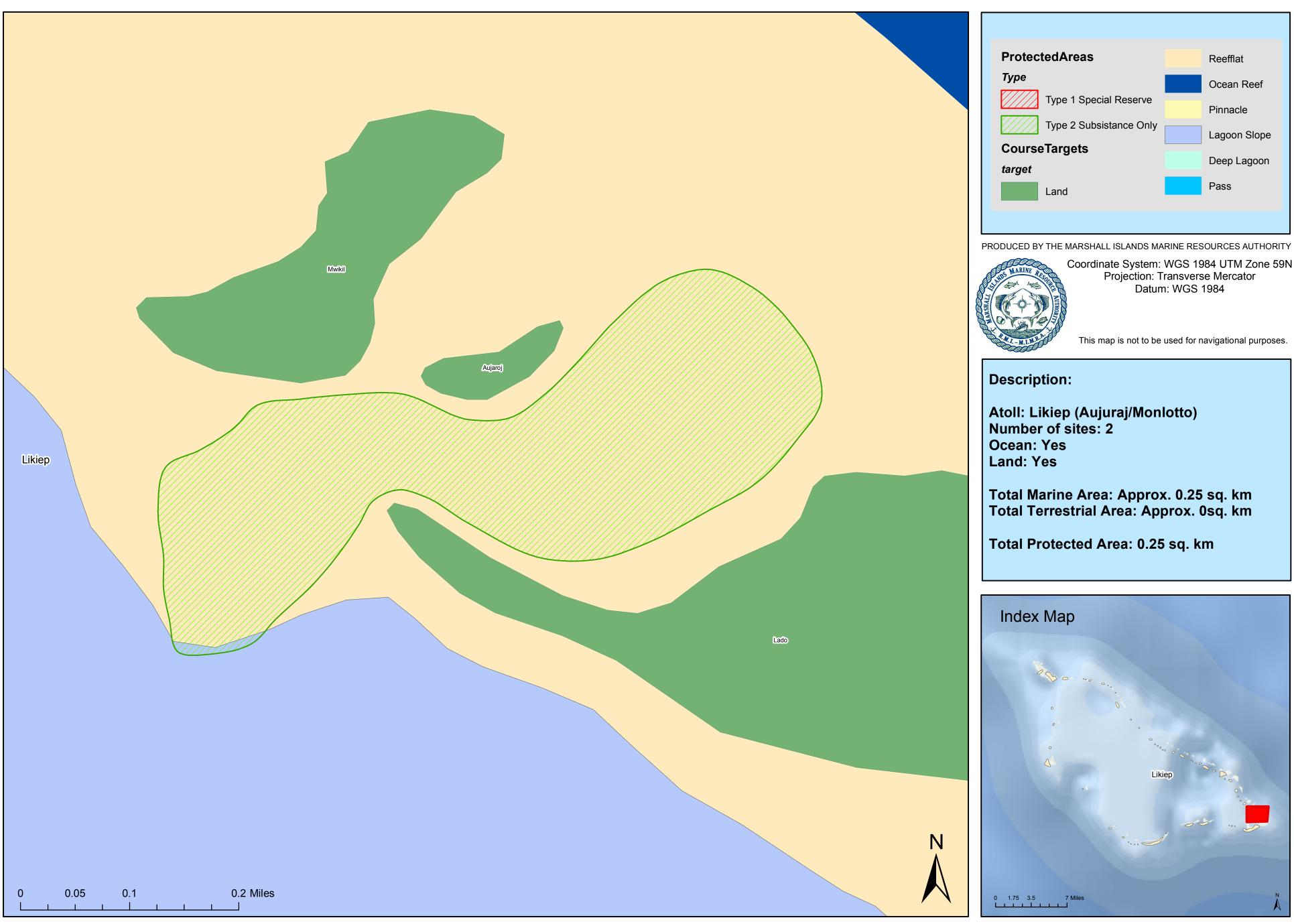
What is a Protected Area?

A protected area is an area where natural resources are effectively conserved and managed under the rules and regulations set out in a management plan. There are two types of protected areas: Type I – Areas where sustainable subsistence harvesting is allowed. Only very limited commercial use of natural resources is permitted. Type II – This type of area is subject to no-take or a very low level of subsistence or special occasion activities. A high level of protection for biodiversity is provided.



Ν

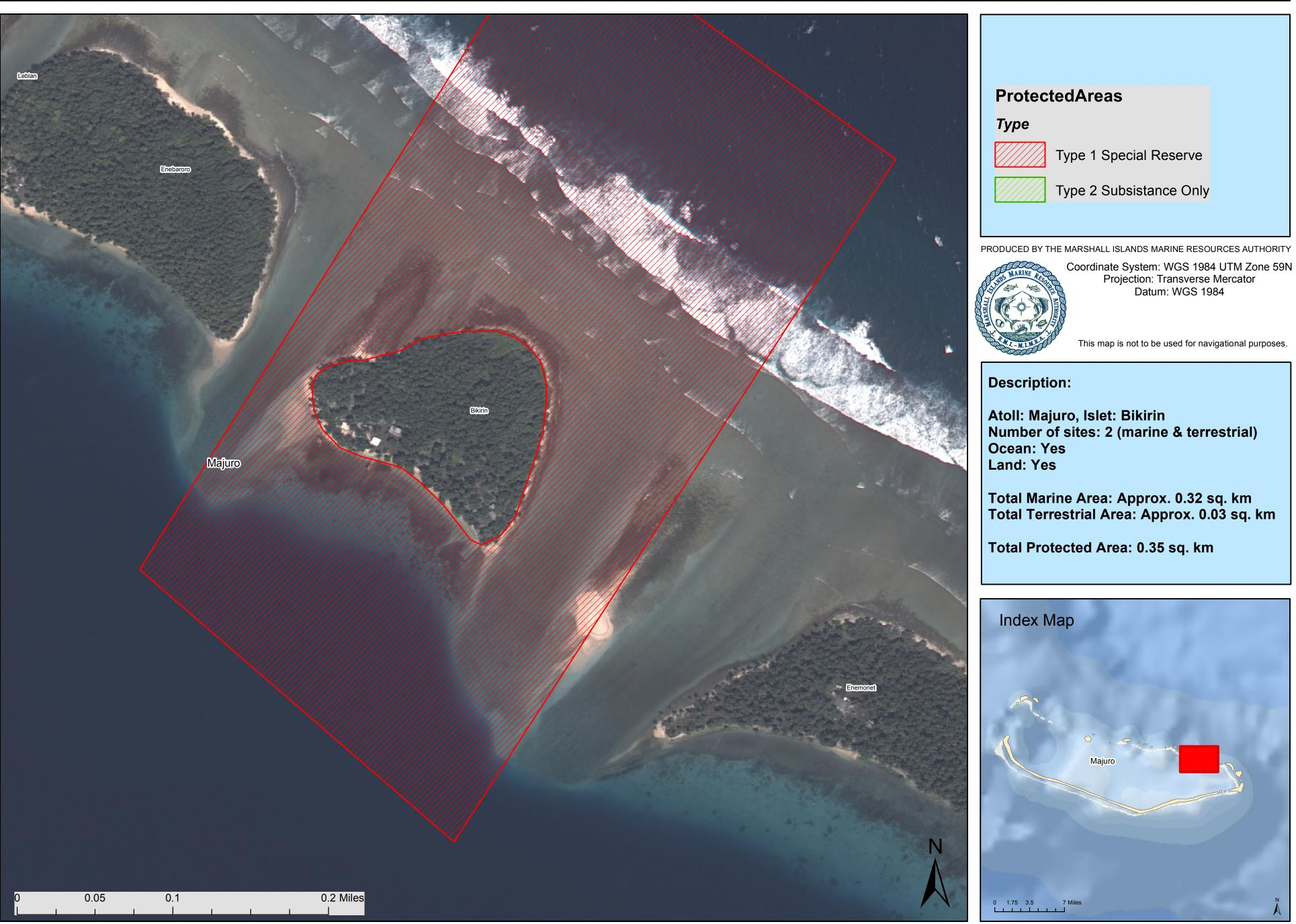
Likiep Atoll Protected Area - Aujuraj/Monlotto



What is a Protected Area?

A protected area is an area where natural resources are effectively conserved and managed under the rules and regulations set out in a management plan. There are two types of protected areas: Type I – Areas where sustainable subsistence harvesting is allowed. Only very limited commercial use of natural resources is permitted. Type II – This type of area is subject to no-take or a very low level of subsistence or special occasion activities. A high level of protection for biodiversity is provided.

Majuro Atoll Protected Area - Bikirin



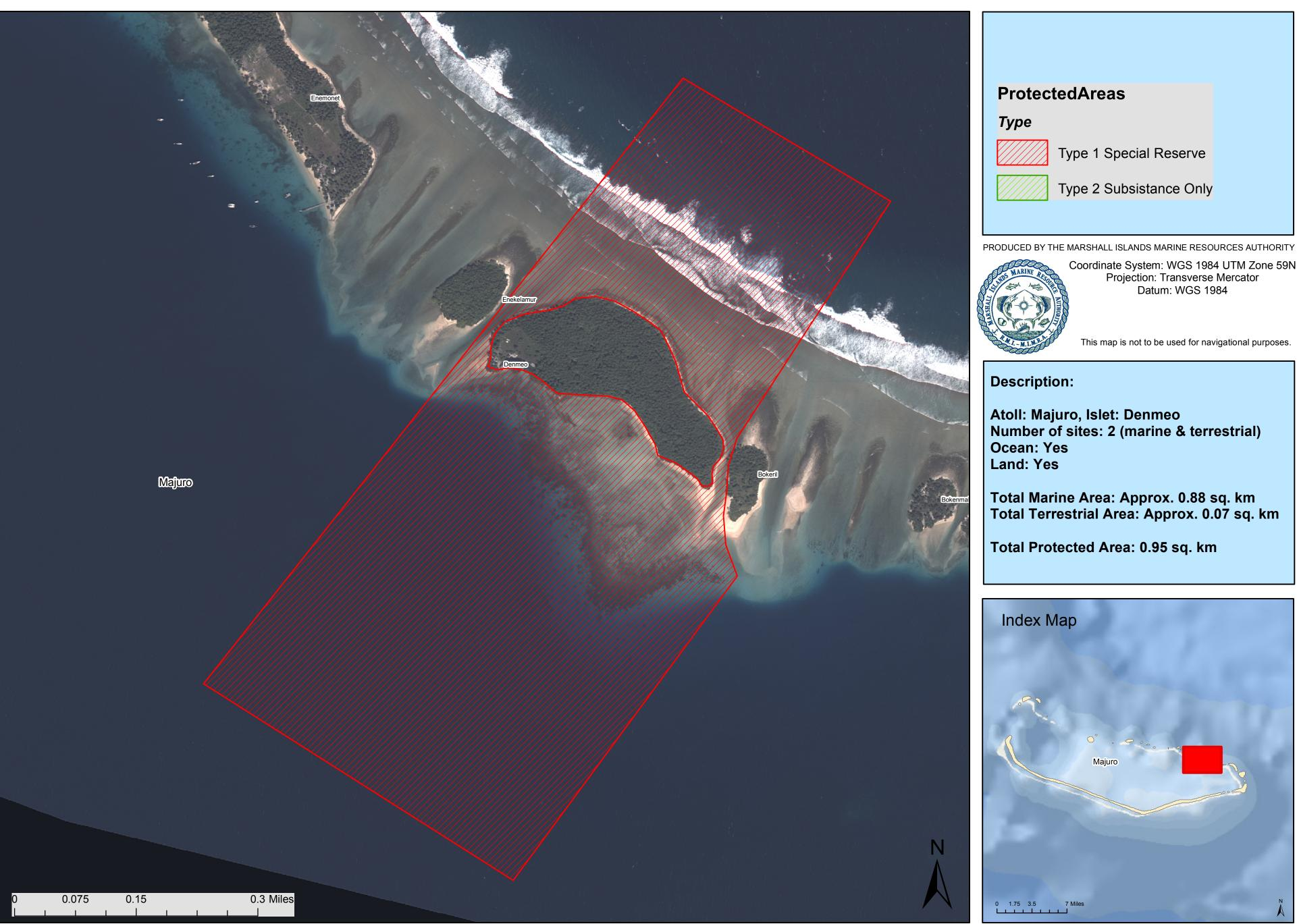
What is a Protected Area?

A protected area is an area where natural resources are effectively conserved and managed under the rules and regulations set out in a management plan. There are two types of protected areas: Type I – Areas where sustainable subsistence harvesting is allowed. Only very limited commercial use of natural resources is permitted. Type II – This type of area is subject to no-take or a very low level of subsistence or special occasion activities. A high level of protection for biodiversity is provided.





Majuro Atoll Protected Area - Denmeo



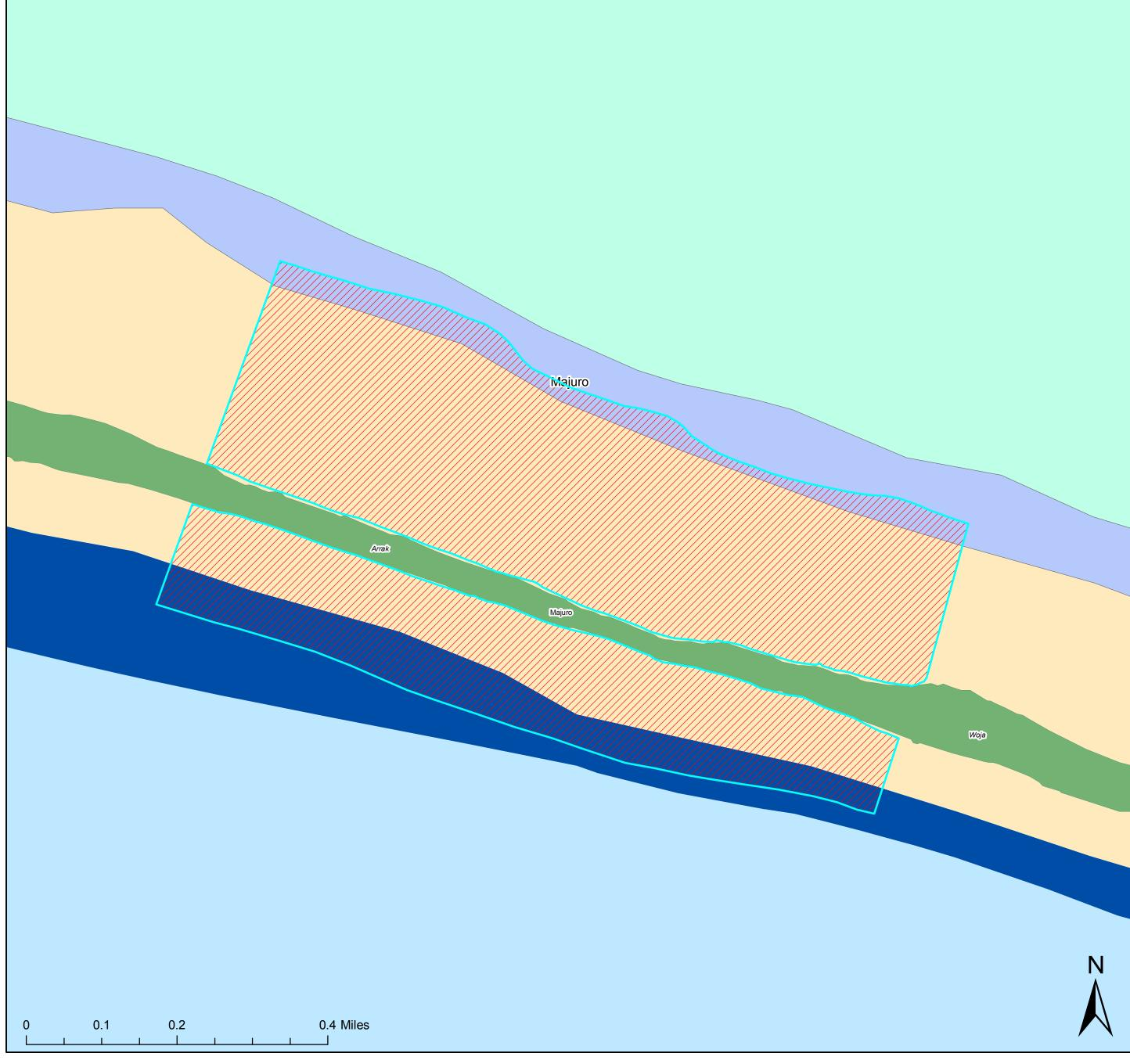
What is a Protected Area?

A protected area is an area where natural resources are effectively conserved and managed under the rules and regulations set out in a management plan. There are two types of protected areas: Type I – Areas where sustainable subsistence harvesting is allowed. Only very limited commercial use of natural resources is permitted. Type II – This type of area is subject to no-take or a very low level of subsistence or special occasion activities. A high level of protection for biodiversity is provided.





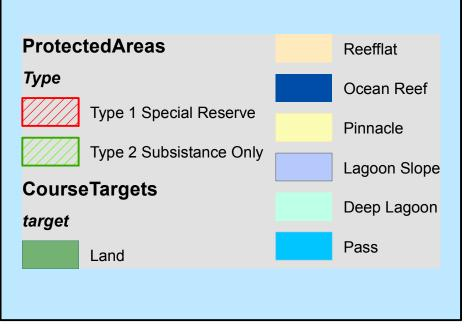
Majuro Atoll Protected Area - Woja



What is a Protected Area?

A protected area is an area where natural resources are effectively conserved and managed under the rules and regulations set out in a management plan. There are two types of protected areas: Type I – Areas where sustainable subsistence harvesting is allowed. Only very limited commercial use of natural resources is permitted.

Type II – This type of area is subject to no-take or a very low level of subsistence or special occasion activities. A high level of protection for biodiversity is provided.



PRODUCED BY THE MARSHALL ISLANDS MARINE RESOURCES AUTHORITY



Coordinate System: WGS 1984 UTM Zone 59N Projection: Transverse Mercator Datum: WGS 1984

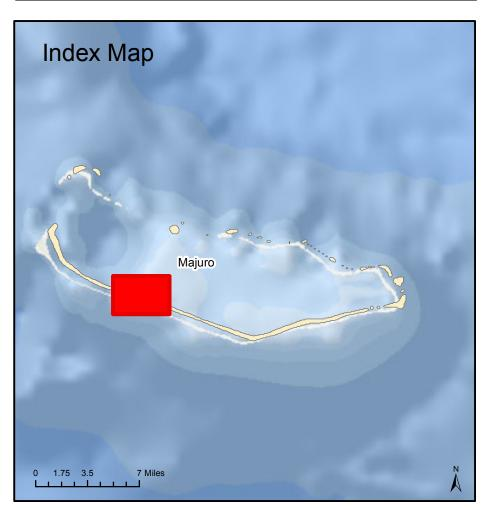
This map is not to be used for navigational purposes.

Description:

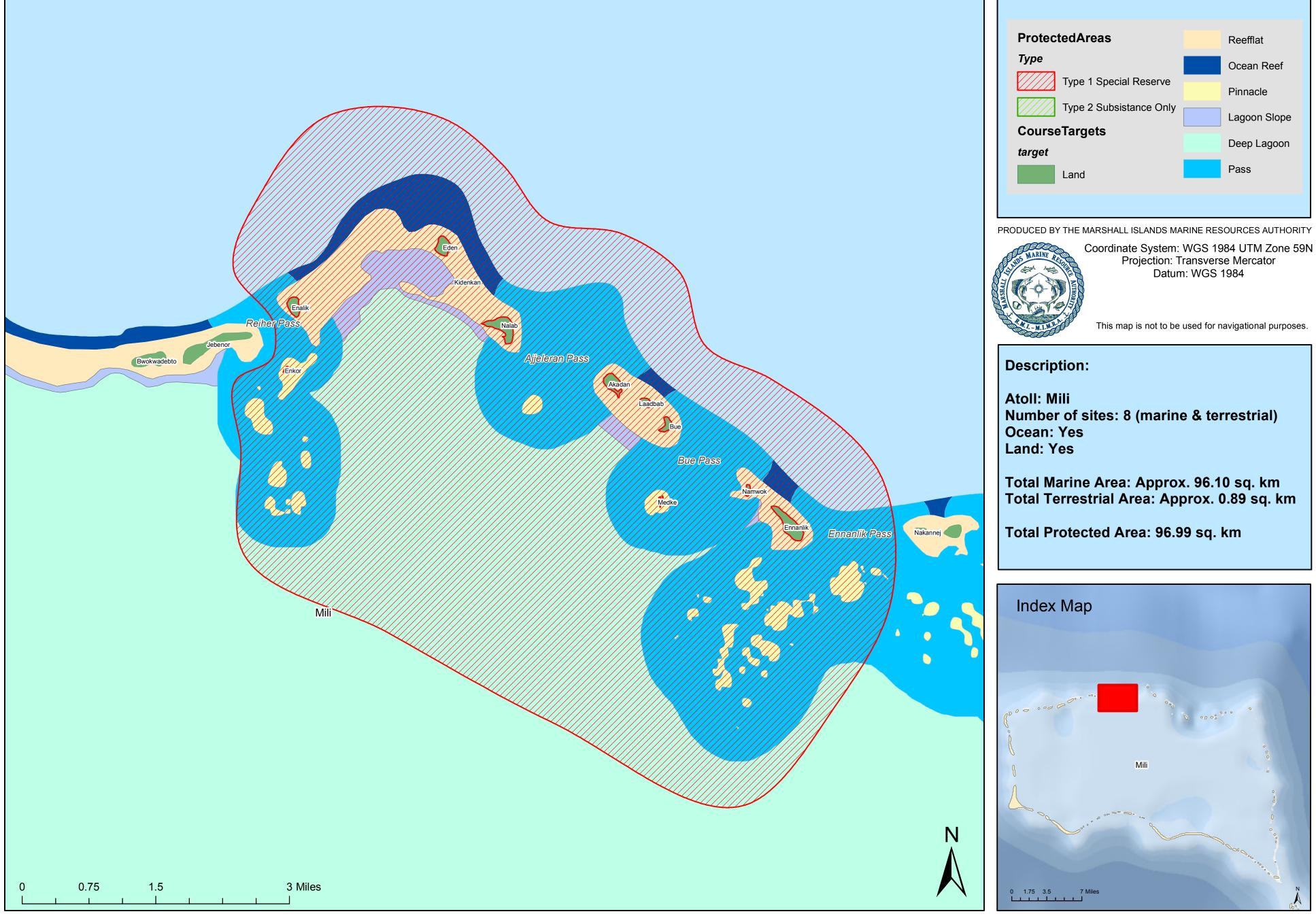
Atoll: Majuro, Islet: Woja Number of sites: 1 (lagoon & ocean) Ocean: Yes Land: No

Total Marine Area: Approx. 1.01 sq. km Total Terrestrial Area: Approx. 0 sq. km

Total Protected Area: 1.01 sq. km



Mili Atoll Protected Area



What is a Protected Area?

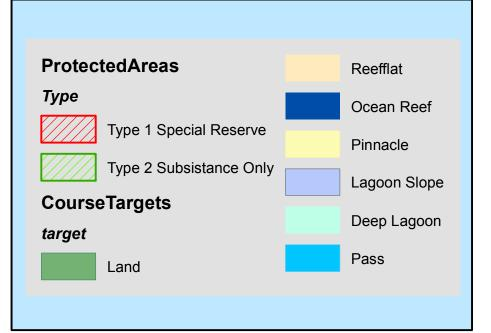
A protected area is an area where natural resources are effectively conserved and managed under the rules and regulations set out in a management plan. There are two types of protected areas: Type I – Areas where sustainable subsistence harvesting is allowed. Only very limited commercial use of natural resources is permitted. Type II – This type of area is subject to no-take or a very low level of subsistence or special occasion activities. A high level of protection for biodiversity is provided.

Namdrik Atoll Protected Area



What is a Protected Area?

A protected area is an area where natural resources are effectively conserved and managed under the rules and regulations set out in a management plan. There are two types of protected areas: Type I – Areas where sustainable subsistence harvesting is allowed. Only very limited commercial use of natural resources is permitted. Type II – This type of area is subject to no-take or a very low level of subsistence or special occasion activities. A high level of protection for biodiversity is provided.



PRODUCED BY THE MARSHALL ISLANDS MARINE RESOURCES AUTHORITY



Coordinate System: WGS 1984 UTM Zone 59N Projection: Transverse Mercator Datum: WGS 1984

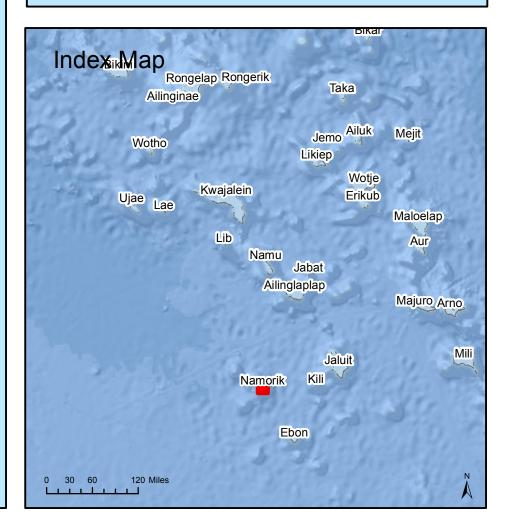
This map is not to be used for navigational purposes.

Description:

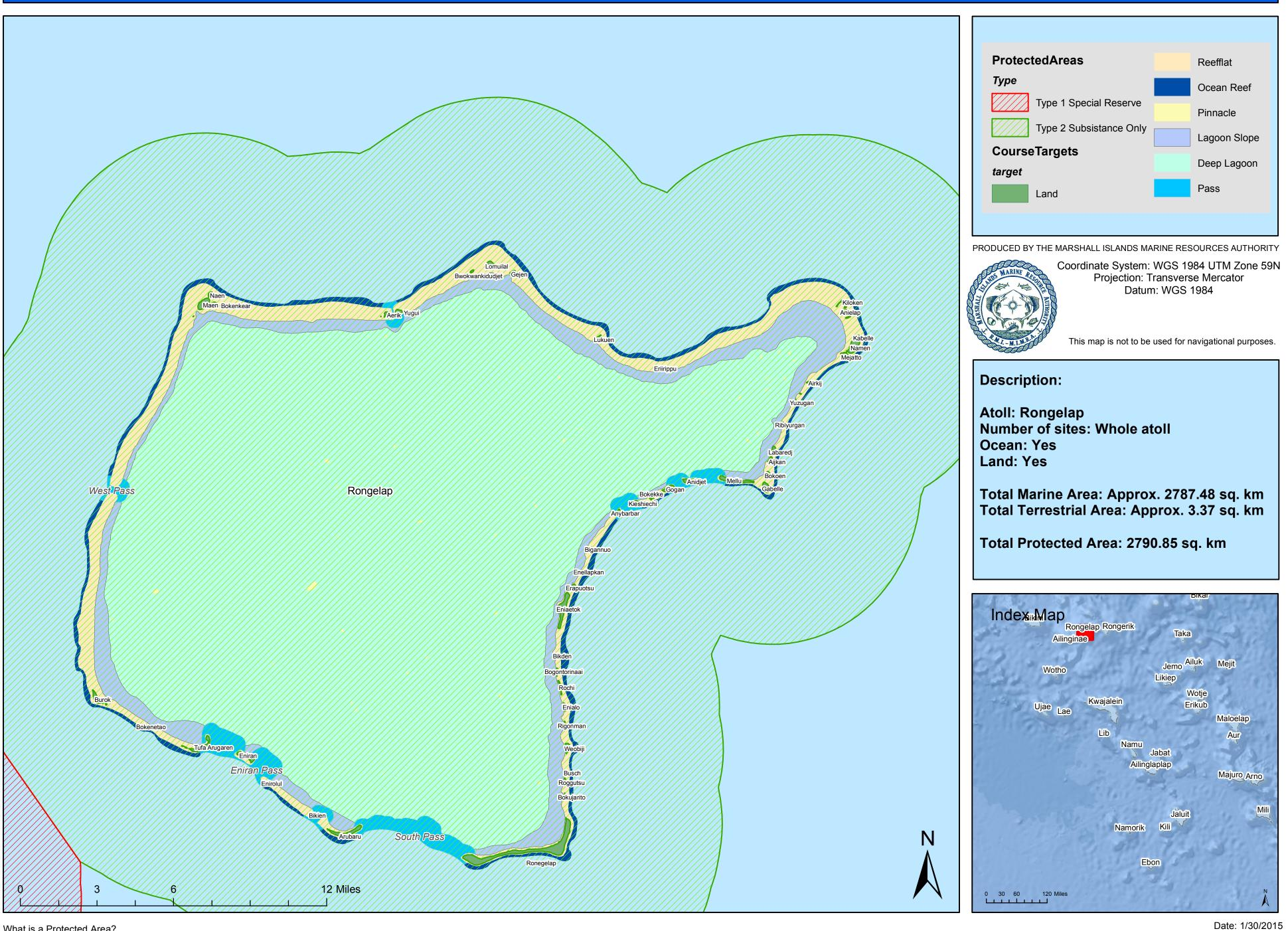
Atoll: Namdrik Number of sites: 2 (marine & terrestrial) Ocean: Yes Land: Yes

Total Marine Area: Approx. 16.19 sq. km Total Terrestrial Area: Approx. 0.98 sq. km

Total Protected Area: 17.17 sq. km



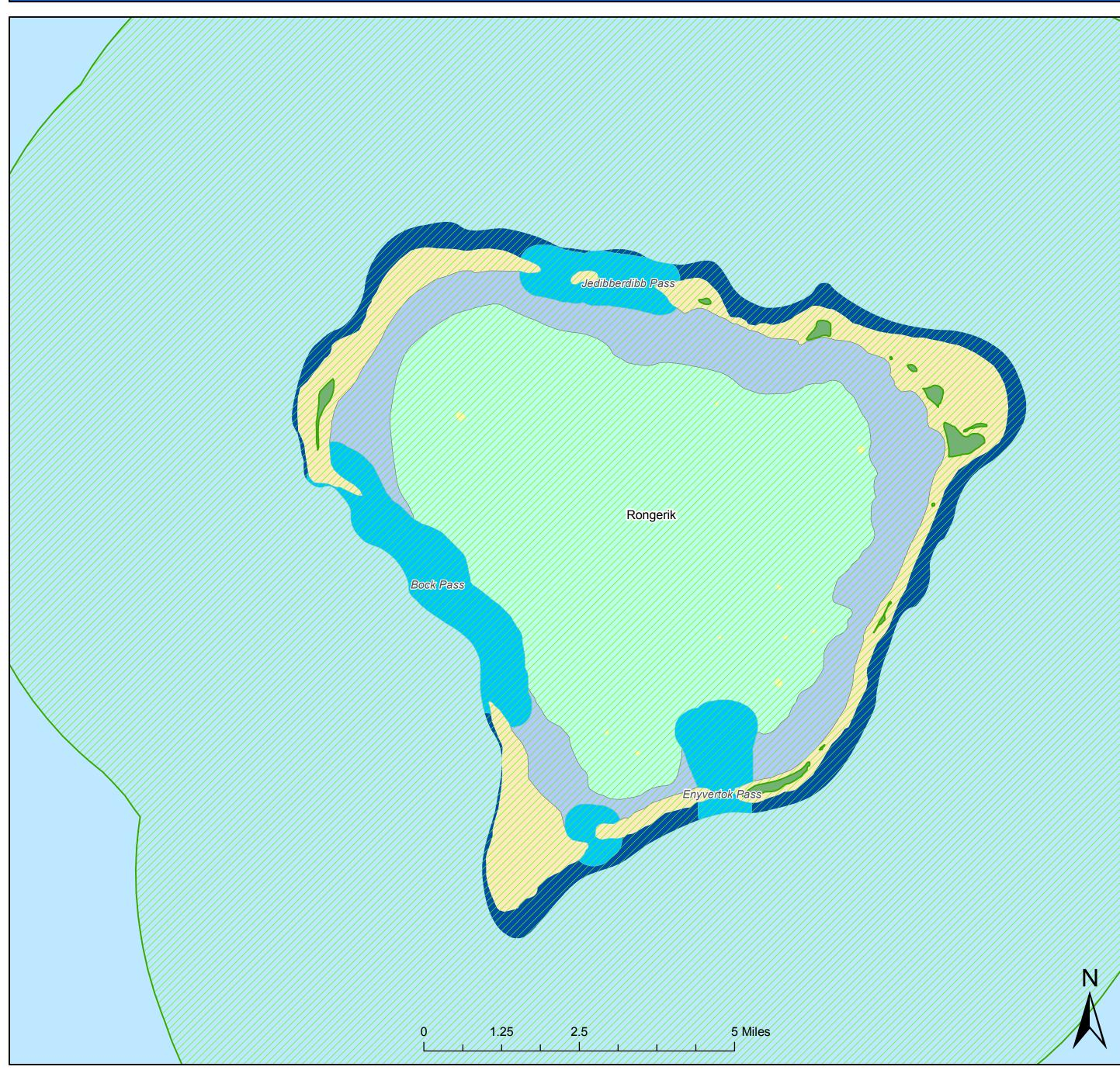
Rongelap Atoll Protected Area



What is a Protected Area?


A protected area is an area where natural resources are effectively conserved and managed under the rules and regulations set out in a management plan. There are two types of protected areas: Type I – Areas where sustainable subsistence harvesting is allowed. Only very limited commercial use of natural resources is permitted. Type II – This type of area is subject to no-take or a very low level of subsistence or special occasion activities. A high level of protection for biodiversity is provided.

Rongerik Atoll Protected Area



What is a Protected Area?

A protected area is an area where natural resources are effectively conserved and managed under the rules and regulations set out in a management plan. There are two types of protected areas: Type I – Areas where sustainable subsistence harvesting is allowed. Only very limited commercial use of natural resources is permitted. Type II – This type of area is subject to no-take or a very low level of subsistence or special occasion activities. A high level of protection for biodiversity is provided.



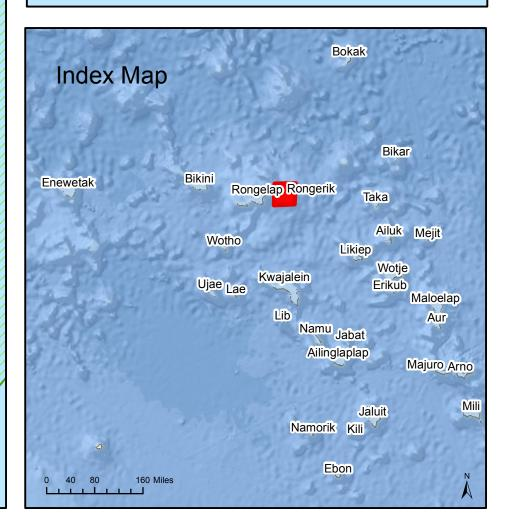
This map is not to be used for navigational purposes.

Description:

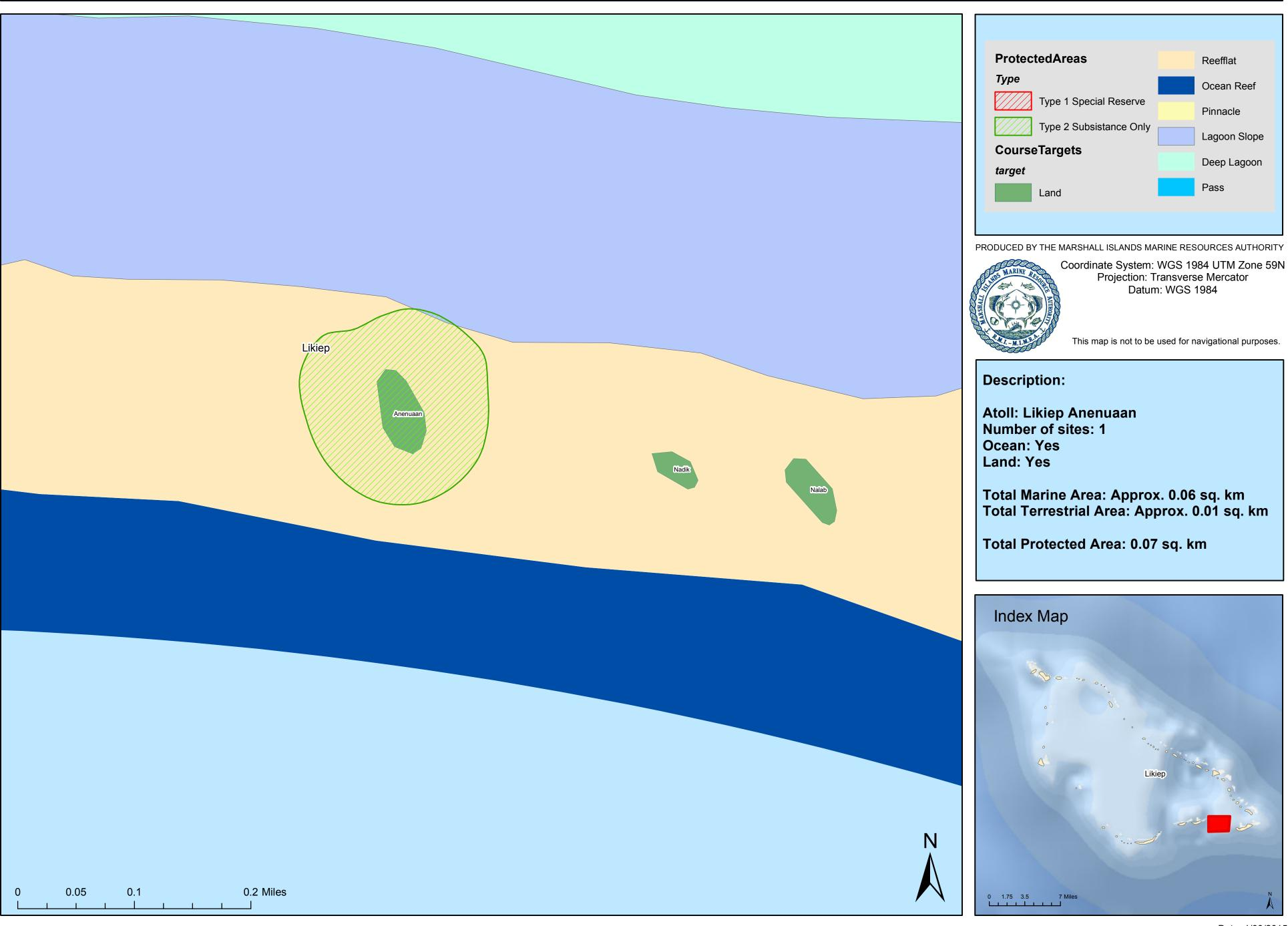
Atoll: Rongerik Number of sites: Whole atoll Ocean: Yes Land: Yes

Total Marine Area: Approx.1002.38 sq. km Total Terrestrial Area: Approx. 1.59 sq. km

Total Protected Area: 1003.97 sq. km



Likiep Atoll Protected Area - Anenuaan



What is a Protected Area?

A protected area is an area where natural resources are effectively conserved and managed under the rules and regulations set out in a management plan. There are two types of protected areas: Type I – Areas where sustainable subsistence harvesting is allowed. Only very limited commercial use of natural resources is permitted. Type II – This type of area is subject to no-take or a very low level of subsistence or special occasion activities. A high level of protection for biodiversity is provided.